

CROSS-BORDER INSTITUTE

THE GORDIE HOWE INTERNATIONAL BRIDGE AND ECONOMIC OPPORTUNITIES IN WINDSOR-ESSEX

Bill Anderson, Director, Cross-Border Institute IPPSR Forum, Lansing MI, April 20, 2016



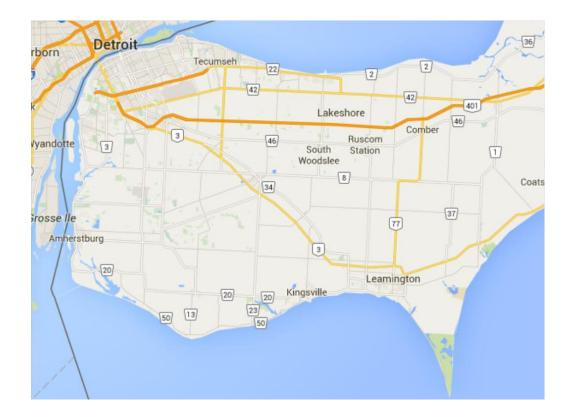
Federal Economic Development Agency for Southern Ontario Agence fédérale de développement économique pour le Sud de l'Ontario

University of Windsor



www.cbinstitute.ca

WINDSOR-ESSEX REGION





WINDSOR-ESSEX REGION

- Population
 - City of Windsor: 211 K
 - Windsor-Essex Region: 389 K
- Economy

iversity of Windsor

- "Automotive Capitol of Canada" (one of two claimants)
- Industrial employment above average, office employment below
- Agrifood: expanding greenhouse produce industry
- Highest unemployment rate in Canada until recently
- Highly integrated across the border

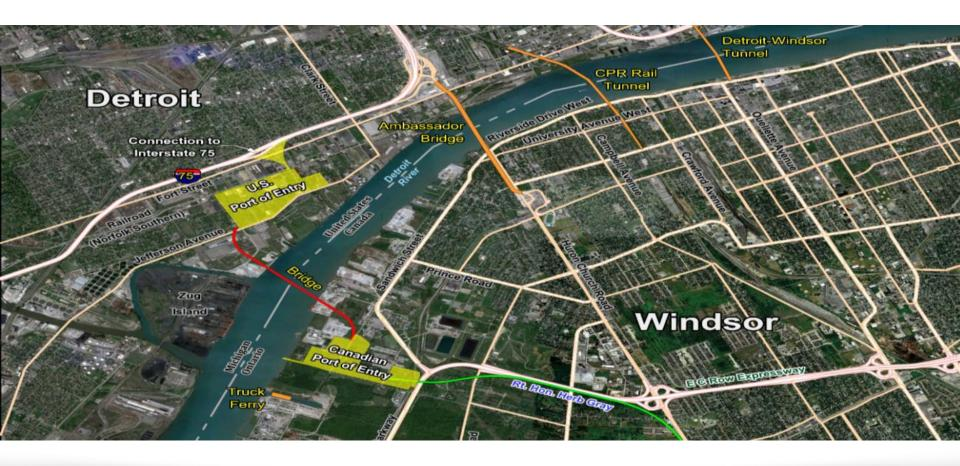


PARKWAY AND BRIDGE (EA REPORT, DECEMBER 2008)

EXHIBIT E.1 - RECOMMENDED PLAN











Don't sit back and let new crossing become a 'Windsor bypass'

CONTRIBUTOR

More from Contributor (HTTP://WINDSORSTAR.COM/AUTHOR/CONTRIBUTOR)

Published on: December 11, 2015 | Last Updated: December 11, 2015 11:36 AM EDT



A photograph of hockey legend Gordie Howe is displayed on the riverfront after a news conference in Windsor announcing the name of the planned new bridge connecting Windsor and Detroit by 2020. (Dave Childley/The Canadian Press) DAVE CHIDLEY / THE CANADIAN PRESS

By Bill Anderson and Laurie Tannous





THE GORDIE: WHY DOES IT MATTER TO W-E?

HIGHWAY TO HIGHWAY

Eliminates 17 signalized intersections between 401 and the border

URBAN PLANNING

Directs cross-border traffic away from densely settled areas

LOCAL INDUSTRY

FCA van plant alone requires hundreds of daily crossings

MORE RELIABLE CROSSING

Less uncertainty about crossing time will reduce cross-border supply chain costs.

REDUNDANCY

Closure of existing bridge would be an economic catastrophe for Windsor-Essex

IMPROVED GEOGRAPHY

Say what?

University of Windsor

CROSS-BORDER

www.cbinstitute.ca

HOW TO IMPROVE YOUR GEOGRAPHY

The location of economic activities depends on two classes of geographical attributes

Site Attributes: local characteristics of a place such as landforms, soils, climate, plus local facilities or amenities.

Situation Attributes: accessibility of a place to other places with which it can interact to mutual economic benefit.

The purpose of building transportation infrastructure is to improve situations attributes of all the places it serves.





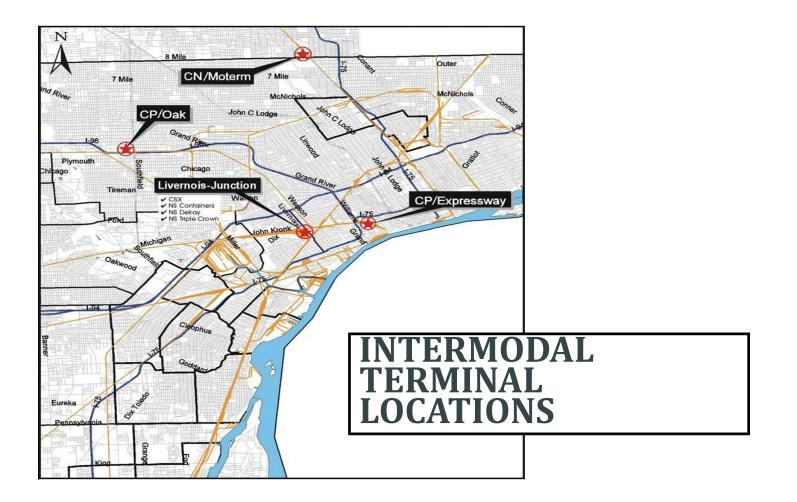
ACCESS TO WHAT?

- Markets for output
 - Consumers
 - Firms
- Sources of inputs
 - Raw materials
 - Intermediate goods
- Recreational, educational, and health care services

CROSS-BORDER

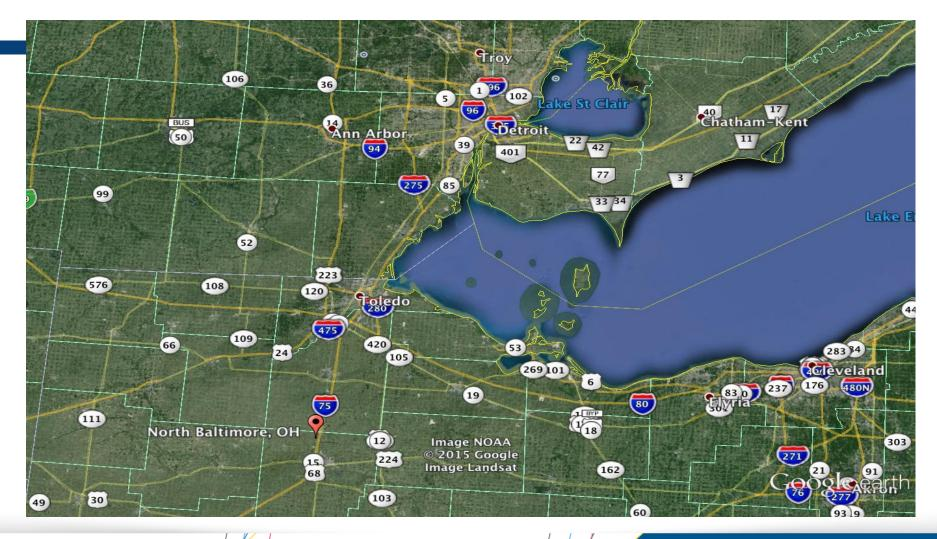
- Shoppers (and shopping), tourists
- Other transportation infrastructure

University of Windsor









₩ University of Windsor

CROSS-BORDER INSTITUTE

WHAT WE NEED TO ASK

- What economic activities can benefit most from improved accessibility provided by the new infrastructure?
- Are the benefits sufficient to make a material difference in the viability, profitability, or scale of those activities?
- Where in the Windsor-Essex region might those activities expand or locate?
- What needs to be done by civic groups or agencies at any level of government to unlock opportunities and give viable initiatives a head start?

University of Windsor

